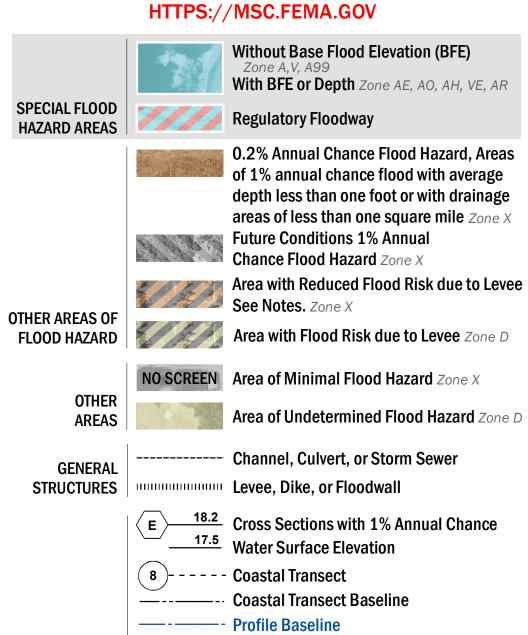


SEE FIS REPORT FOR DETAILED LEGEND AND INDEX MAP FOR FIRM PANEL LAYOUT THE INFORMATION DEPICTED ON THIS MAP AND SUPPORTING DOCUMENTATION ARE ALSO AVAILABLE IN DIGITAL FORMAT AT



- Hydrographic Feature

Jurisdiction Boundary

Base Flood Elevation Line (BFE)

Limit of Study

OTHER

FEATURES

For information and questions about this Flood Insurance Rate Map (FIRM), available products associated with this FIRM, including historic versions, the current map date for each FIRM panel, how to order products, or the National Flood Insurance Program (NFIP) in general, please call the FEMA Map Information eXchange at 1-877-FEMA-MAP (1-877-336-2627) or visit the FEMA Flood Map Service Center website at https://msc.fema.gov. Available products may include previously issued Letters of Map Change, a Flood Insurance Study Report, and/or digital versions of this map. Many of these products can be ordered or obtained directly from the website.

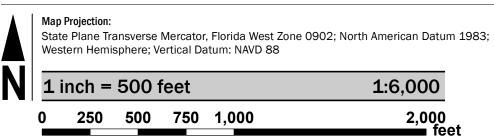
the current FIRM Index. These may be ordered directly from the Flood Map Service Center at the number listed For community and countywide map dates refer to the Flood Insurance Study Report for this jurisdiction.

Communities annexing land on adjacent FIRM panels must obtain a current copy of the adjacent panel as well as

To determine if flood insurance is available in this community, contact your Insurance agent or call the National

Flood Insurance Program at 1-800-638-6620.

Base map information shown on this FIRM was provided by Lee County, dated 2008 and 2018; the Florida Department of Transportation, dated 2017 and 2018; the U.S. Department of Agriculture, dated 2018; and the U.S. Department of Transportation, dated 2017.



meters

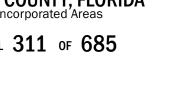
500

125 PANEL LOCATOR

Dee County 0282 0301 0302 0306	
0283 0284 0303 0304 0308	
0291 0292 0311 0312 0316	
0295 0313* 0314 0318	
0431 0432 0475*	
*PANEL NOT PRINTED	

NATIONAL FLOOD INSURANCE PROGRAM FLOOD INSURANCE RATE MAP


LEE COUNTY, FLORIDA and Incorporated Areas PANEL 311 OF 685



Panel Contains: COMMUNITY LEE COUNTY

FEMA

NUMBER PANEL SUFFIX 125124 0311



VERSION NUMBER 2.4.3.5 MAP NUMBER 12071C0311G MAP REVISED **NOVEMBER 17, 2022**