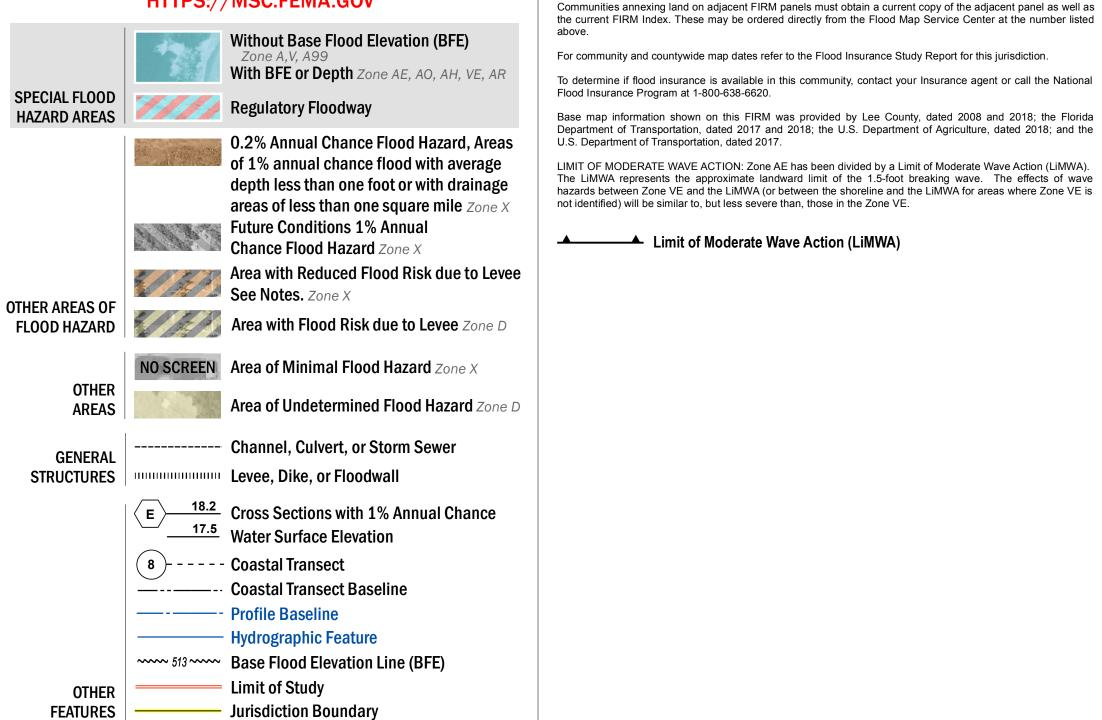


## **FLOOD HAZARD INFORMATION**

## SEE FIS REPORT FOR DETAILED LEGEND AND INDEX MAP FOR FIRM PANEL LAYOUT THE INFORMATION DEPICTED ON THIS MAP AND SUPPORTING **DOCUMENTATION ARE ALSO AVAILABLE IN DIGITAL FORMAT AT** HTTPS://MSC.FEMA.GOV




NOTES TO USERS

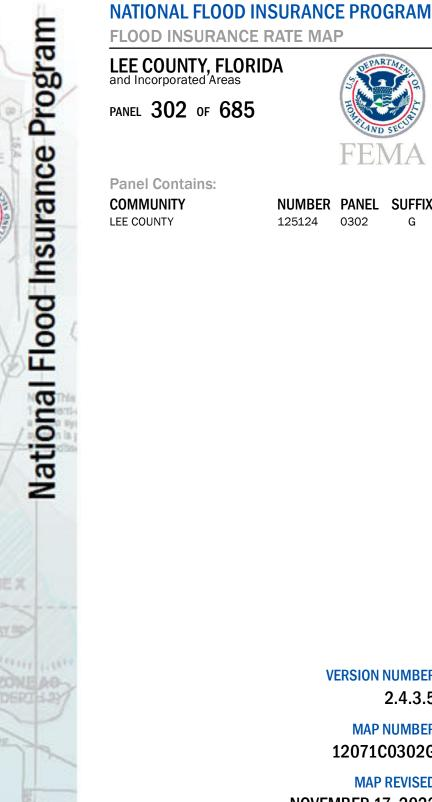
For information and questions about this Flood Insurance Rate Map (FIRM), available products associated with this FIRM, including historic versions, the current map date for each FIRM panel, how to order products, or the National Flood Insurance Program (NFIP) in general, please call the FEMA Map Information eXchange at 1-877-FEMA-MAP (1-877-336-2627) or visit the FEMA Flood Map Service Center website at https://msc.fema.gov.

Available products may include previously issued Letters of Map Change, a Flood Insurance Study Report, and/or

digital versions of this map. Many of these products can be ordered or obtained directly from the website.

## SCALE





**VERSION NUMBER** 2.4.3.5 **MAP NUMBER** 12071C0302G

NUMBER PANEL SUFFIX

G

125124 0302

MAP REVISED NOVEMBER 17, 2022

## (EL 9)