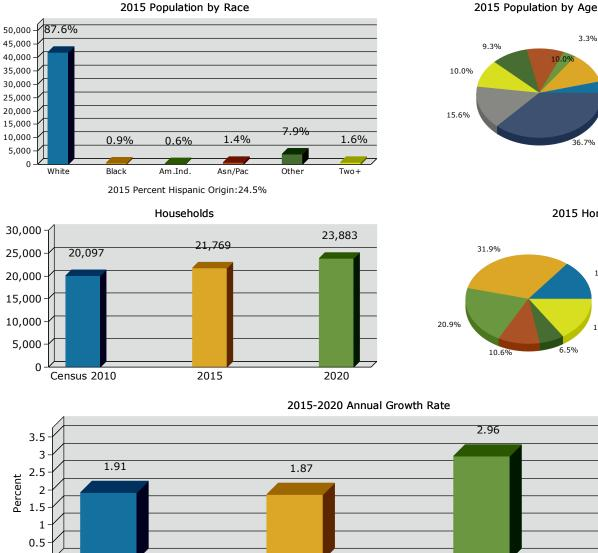


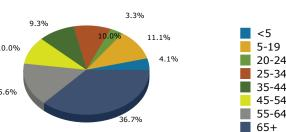
Graphic Profile

CITY: Bonita Springs Area: 46.73 square miles

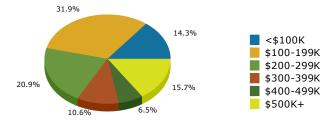
Prepared by Esri

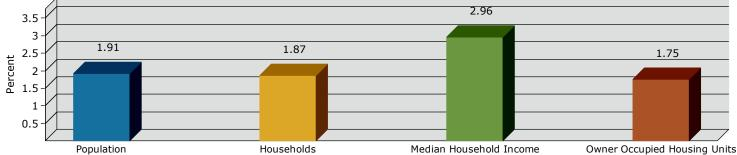
Latitude: 26.35589467 Longitude: -81.7868081

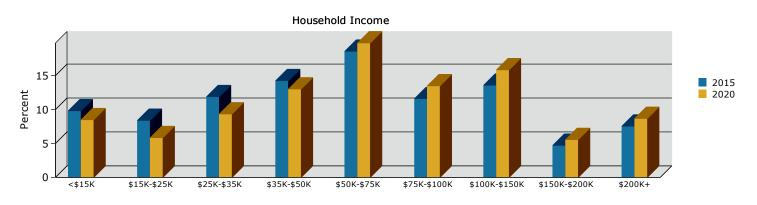




2015 Home Value







Source: U.S. Census Bureau, Census 2010 Summary File 1. Esri forecasts for 2015 and 2020.