




S06-T45-R24 2016 Aerial

Product of GIS and Map Sales Department Lee County Property Appraiser's Office Kenneth M. Wilkinson, C.F.A. Property Appraiser








MAP DISCLAIMER:

Maps and documents made available by the Lee County Property Appraiser's Office are created as part of a Geographic Information System (GIS) that compiles records, information, and data from various departments, cities, county, state and fe deral sources. Users are encouraged to examine the documentation or metadata associated with the data on which this map is based for information related to its accuracy, currency, and limitations.

Source:	Lee County Property Appraiser Lee County BOCC Pictometry
Aerial Date:	January, 2016
Map Date:	April 16, 2018
Prepared By:	Walter Idlette

File Location:G:\ArcMapMXD\2018\S06-T45-R24 2016 Aerial_36x36.mxdG:\StockMaps\StockMapsPDF\2018\S06-T45-R24 2016 Aerial_36x36.pdf



 Map Scale: 1 inch = 200 feet
 for Plot Size: 36" x 36"